

India Meteorological Department (Ministry of Earth Sciences)

BULLETIN NO. 24 (BOB/03/2022)

TIME OF ISSUE: 2115 HOURS IST

DATED: 10.05.2022

FROM: INDIA METEOROLOGICAL DEPARTMENT (FAX NO. 24643965/24699216/24623220)

TO: CONTROL ROOM, NDM, MINISTRY OF HOME AFFAIRS (FAX.NO. 23093750) CONTROL ROOM NDMA (FAX.NO. 26701729) CABINET SECRETARIAT (FAX.NO.23012284, 23018638) PS TO HON'BLE MINISTER FOR S & T AND EARTH SCIENCES (FAX NO.23316745) SECRETARY, MOES (FAX NO. 24629777) H.Q. (INTEGRATED DEFENCE STAFF AND CDS) (FAX NO. 23005137/23005147) DIRECTOR GENERAL, DOORDARSHAN (23385843) DIRECTOR GENERAL, AIR (23421105, 23421219) PIB MOES (FAX NO. 23389042) UNI (FAX NO. 23355841) D.G. NATIONAL DISASTER RESPONSE FORCE (NDRF) (FAX NO. 26105912, 2436 3260) DIRECTOR, PUNCTUALITY, INDIAN RAILWAYS (FAX NO. 23388503) ADMINISTRATOR, ANDAMAN & NICOBAR ISLANDS (FAX NO. 03192-232656) CHIEF SECRETARY, TAMIL NADU (FAX NO 044-25672304) CHIEF SECRETARY, PUDUCHERRY (FAX NO 0413-2334145) CHIEF SECRETARY, ANDHRA PRADESH (FAX NO. 0863-2441029, 08645-246600) CHIEF SECRETARY, ODISHA (FAX NO. 0674-2536660) CHIEF SECRETARY, WEST BENGAL (FAX NO. 033-22144328)

Sub: Severe Cyclonic Storm 'ASANI' over Westcentral Bay of Bengal - CYCLONE WARNING for Andhra Pradesh coast (Red Message)

The Severe Cyclonic Storm 'Asani' (pronounced as Asani) over Westcentral and adjoining southwest Bay of Bengal moved northwestwards with a speed of 06 kmph during past 06 hours and lay centered at 1730 hours IST of today, the 10th May, over westcentral Bay of Bengal near latitude 15.2°N and longitude 82.2°E, 190 km south of Kakinada (Andhra Pradesh), 300 km southwest of Visakhapatnam (Andhra Pradesh), 530 km southwest of Gopalpur (Odisha) and 630 km southwest of Puri (Odisha).

It is very likely to move nearly northwestwards and reach Westcentral Bay of Bengal close to Andhra Pradesh coast by 11th May morning. Thereafter, it is very likely to recurve slowly north-northeastwards, move along Yanam, Kakinada & Visakhapatnam coasts and emerge into westcentral and adjoining Northwest Bay of Bengal off North Andhra Pradesh and Odisha coasts. It is likely to weaken gradually into a Cyclonic Storm by 11th May morning and into a depression by 12th May morning.

The cyclonic storm is under the continuous surveillance of Doppler Weather Radar (DWR) at Machilipatnam (Andhra Pradesh).

Date/Time(IST)	Position (Lat. ⁰ N/ long. ⁰ E)	Maximum sustained surface wind speed (Kmph)	Category of cyclonic disturbance
10.05.22/1730	15.2/82.2	90-100 gusting to 110	Severe Cyclonic Storm
10.05.22/2330	15.6/81.9	85-95 gusting to 105	Severe Cyclonic Storm
11.05.22/0530	16.2/81.9	80-90 gusting to 100	Cyclonic Storm
11.05.22/1130	16.7/82.3	75-85 gusting to 95	Cyclonic Storm
11.05.22/1730	17.0/82.6	60-70 gusting to 80	Cyclonic Storm
12.05.22/0530	17.4/83.3	55-65 gusting to 75	Deep Depression
12.05.22/1730	17.8/84.1	45-55 gusting to 65	Depression

Forecast track and intensity are given in the following table:

<u>Warnings:</u>

(i) Rainfall (warning graphics enclosed)

10th May: Light to moderate rainfall at many places with **heavy to very heavy rainfall** at isolated places is likely over coastal Andhra Pradesh and rainfall at a few places with **heavy rainfall** at isolated places over coastal Odisha from 10th night.

11th May: Light to moderate rainfall at most places with **heavy to very heavy rainfall** at a few places with **isolated extremely heavy falls** is likely over coastal Andhra Pradesh and **heavy rainfall** at isolated places is likely over coastal Odisha & adjoining coastal West Bengal.

12th May: Light to moderate rainfall likely at a few places with **heavy rainfall** at isolated places is likely over coastal areas of Odisha and West Bengal.

(ii) Wind warning

- Gale wind speed reaching 90-100 kmph gusting to 110 kmph is prevailing around the system center over Westcentral Bay of Bengal. It would gradually decrease becoming 85-95 kmph gusting to 105 kmph over Westcentral and adjoining Northwest Bay of Bengal from midnight of 10th May and become 75-85 Kmph gusting to 95 Kmph from morning of 11th May over the same region. Further, it would decrease to 55- 65 Kmph gusting to 75 Kmph over northwest & adjoining Westcentral Bay of Bengal from morning of 12th May.
- Squally wind speed reaching 45-55 kmph gusting to 65 kmph is prevailing along and off Andhra Pradesh coast. It is likely to increase becoming 55-65 Kmph gusting to 75 Kmph from early hours of 11th May and gale wind speed reaching 75-85 kmph gusting to 95 kmph during morning to noon of 11th May along & off Andhra Pradesh coast (Krishna, East & West Godavari, Yanam of Puducherry UT and Visakhapatnam districts).
- Squally wind speed reaching 40-50 kmph gusting to 60 kmph is likely to continue along & off Odisha coast during 10th to 12th May and along & off West Bengal coast during 11th to 12th May evening.

(iii) Sea condition

Sea condition is likely to be Very High over Westcentral Bay of Bengal till midnight of today, the 10th May. It would become high over westcentral & adjoining northwest Bay of Bengal on 11th May and very rough to rough over the same region on 12th May.

(iv) Storm Surge warning (Graphics enclosed)

Storm surge of height about 0.5 m above astronomical tide is likely to inundate low lying areas of Krishna, East & West Godavari, Yanam of Puducherry UT and Vishakhapatnam districts of Andhra Pradesh.

(iv) Fishermen Warning (Graphics enclosed)

- Total suspension of fishing operations over westcentral Bay of Bengal during 10th to 11th and over northwest Bay of Bengal 10 to 12th May.
- Fishermen are advised not to venture into westcentral Bay of Bengal along and off Andhra Pradesh and Odisha coasts during 10th to11th May and into Northwest Bay of Bengal during 10th to 12th May.
- Fishermen out at sea are advised to return to coast.

(v) Advisory for offshore activities

• Regulate offshore operations till 12th May.

(vi) Damage expected: (for Krishna, East & West Godavari, Yanam of Puducherry UT and Vishakhapatnam districts of Andhra Pradesh)

- Damage to thatched huts.
- Minor damage to power and communication lines due to breaking of tree branches.
- Major damage to Kutcha and minor damage to Pucca roads.
- Damage to paddy and other standing crops, banana, papaya trees and orchards
- Inundation of low lying areas

(vii) Action Suggested: (for Krishna, East & West Godavari, Yanam of Puducherry UT and Vishakhapatnam districts of Andhra Pradesh)

- Stay in safe places
- Check for traffic congestion on your route due to heavy rain before leaving for your destination.
- Follow any traffic advisories that are issued in this regard.
- Avoid going to areas that face the water logging problems often.

The system is under continuous surveillance and the next bulletin will be issued at 2330 hours IST of today, the 10th May, 2022.

(Ananda Kumar Das) Scientist-E, RSMC, New Delhi

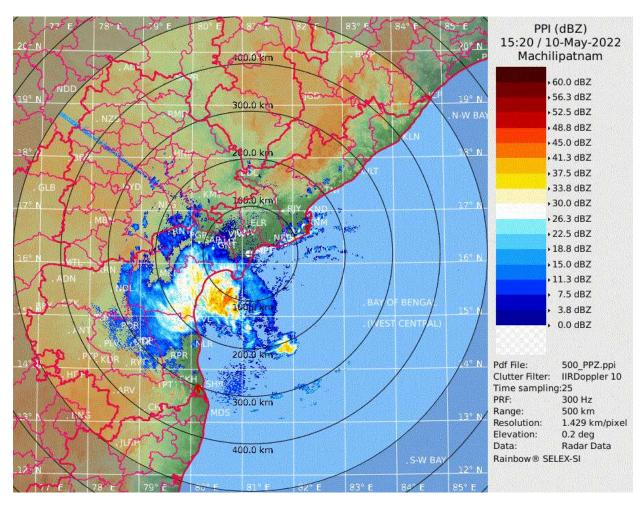
Copy to: ACWC Kolkata/ ACWC Chennai/ CWC Bhubaneswarr/CWC Vishakhapatnam/MO Port Blair

LEGEND: Heavy Rainfall: 64.5 to 115.5mm, Very Heavy Rainfall: 115.6 to 204.4mm Most Places: more than 76% of total stations, Isolated Places: Less than 25% of total

SAT : INSAT-3D IMG IMG_TIR1_TEMP 10.8 um L1C Mercator 10-05-2022/(1430 to 1456) GMT 10-05-2022/(2000 to 2026) IST



28°N CLONIC STORM 26°N 24°N 22°N 20°N 18°N 16°N 14°N 12°N 10°N 8°N 6°N 4°N 2°N 98°E 100°E 74°E 76°E 80°E 86°E 88°E 90°E 92°E 94°E 96°E 78°E 82°E 84°E -20 -50 Celsius 0 IMD,DELHI -10 -30 -70 10



CYCLONIC STORM "ASANI" VIEWED BY THE DWR AT MACHILIPATNAM



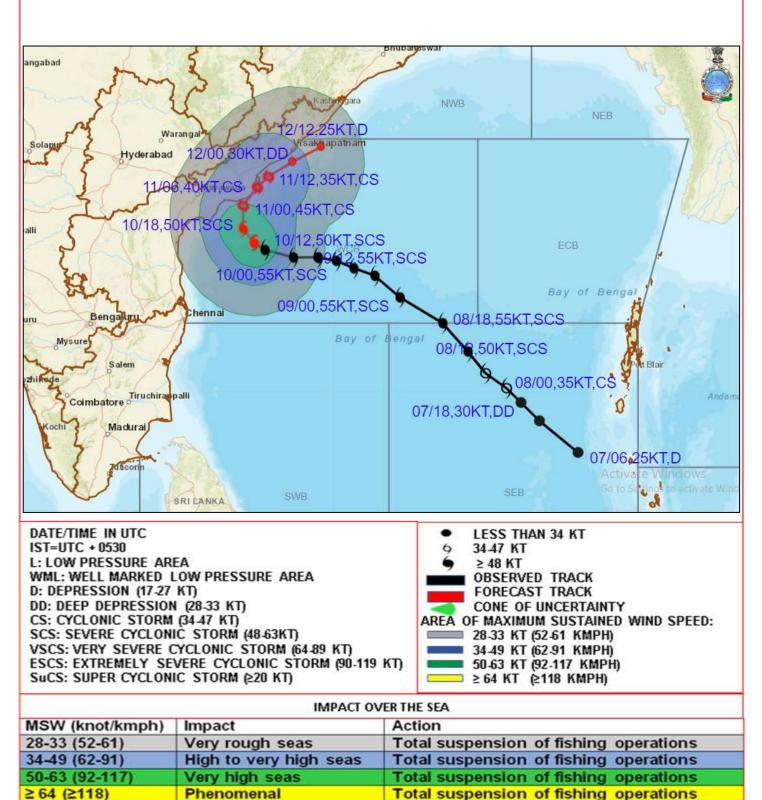
FORECAST TRACK AND INTENSITY OF SEVERE CYCLONIC STORM 'ASANI' ALONGWITH CONE OF UNCERTAINTY OVER WESTCENTRAL BAY OF BENGAL BASED ON 1200 UTC OF 10TH MAY 2022

DATE:TIME IN UTC Bay of Bengal Madara Bay of Bengal Bay of Bengal Bay of Bengal O7/18.30KT.CS O7/18.30KT.DD Start Sta											
	SuCS: SUPER CYCLONIC STORM (≥20 KT) DISTANCE(KM) AND DIRECTION FROM STATIONS										
ST	ΓΑΤΙΟ	NS		11.05.22/12		2	12.05.22/1200				
KAKINAD	A			40, E			220, EN E				
GOPALPU				340,SW			180, SSW	180,SSW			
VISHAKHAPATNAM 100,SW				90,E							
PURI				460,SW			290, SW				
Forecast Date and Time	Lead Period	Lat	Lon	Forecast distance (Station 1	(km) and direction of the cen Station 2		entre from nearest Station 3			4	Station 5
10.05.22/1200	0	15.2	82.2	NARSAPUR (147,SSE)	MACHILIPATNAM/ FRANCHPET (158,SE)		NIDADAVOLE (19	93,SSE)	SSE) KAKINADA (:		BAPATLA (202,ESE)
10.05.22/1800	6	15.6	81.9	NARSAPUR (95,SSE)	MACHILIPATNAM/		NIDADAVOLE (141,SSE) KA		KAKINADA (154,SSW)		VIJAYAWADA /GANNAVARAM (157,SE)
11.05.22/0000	12	16.2	81.9	NARSAPUR (34,SE)	NIDADAVOLE (78,SSE)		MACHILIPATNAM/ FRANCHPET (80,E)		KAKINADA (91,SSW)		VIJAYAWADA /GANNAVARAM (123,ESE)
11.05.22/0600	18	16.7	82.3	KAKINADA (29,SSE)	NARSAPUR (71,ENE)		TUNI (77,SSW)		NIDADAVOLE (78,E)		MACHILIPATNAM/ FRANCHPET (135,ENE)
11.05.22/1200	24	17.0	82.6	TUNI (39,S)	KAKINADA (39,E)		VISHAKHAPATNAM (109,SW)		NIDADAVOLE (110,E)		NARSAPUR (115,ENE)
12.05.22/0000	36	17.4	83.3	VISHAKHAPATNAM (35,S)	TUNI (80,E)		KAKINADA (124,ENE)		KALINGAPATAM (136,SW)		KORAPUT (169,SSE)
12.05.22/1200	48	17.8	84.1	KALINGAPATAM (59,S)	VISHAKHAPATNAM	I (85,E)	TUNI (172,EN	NE)	GOPALPUR (1	33,SSW)	KORAPUT (185,SE)
N : NORTH NNE : NORTH-NORTHEAST NE : NORTHEAST ENE : EAST-NORTHEAST E : EAST ESE : EAST-SOUTHEAST SE : SOUTHEAST SSE : SOUTH-SOUTHEAST S : SOUTH SSW : SOUTH-SOUTHWEST SW : SOUTHWEST WSW : WEST-SOUTHWEST W : WEST WNW : WEST-NORTHWEST NW : NORTHWEST NNW : NORTH-NORTHWEST											

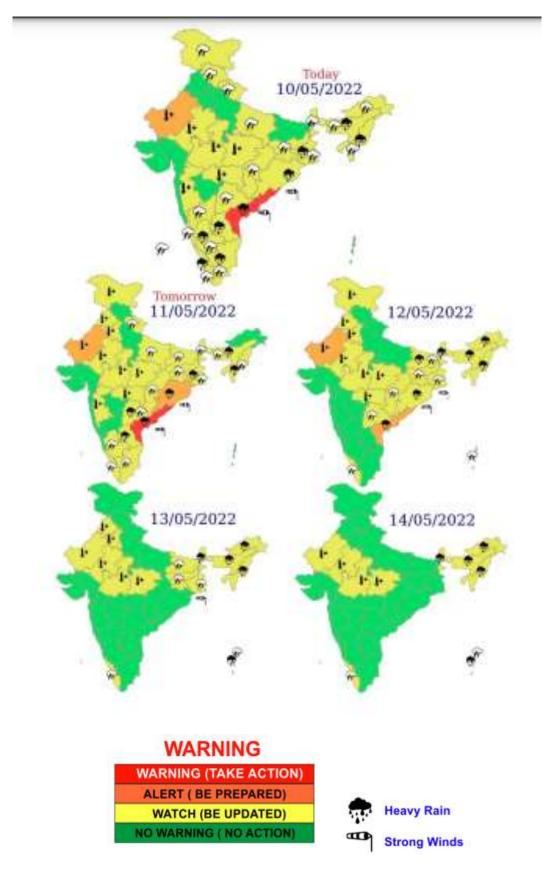
WNW : WEST-NORTHWEST NW : NORTHWEST NNW : NORTH-NORTHWEST



FORECAST TRACK AND INTENSITY ALONGWITH QUADRANT WIND DISTRIBUTION SEVERE CYCLONIC STORM 'ASANI' OVER WESTCENTRAL BAY OF BENGAL BASED ON 1200 UTC OF 10TH MAY 2022



Heavy rainfall warning Graphics

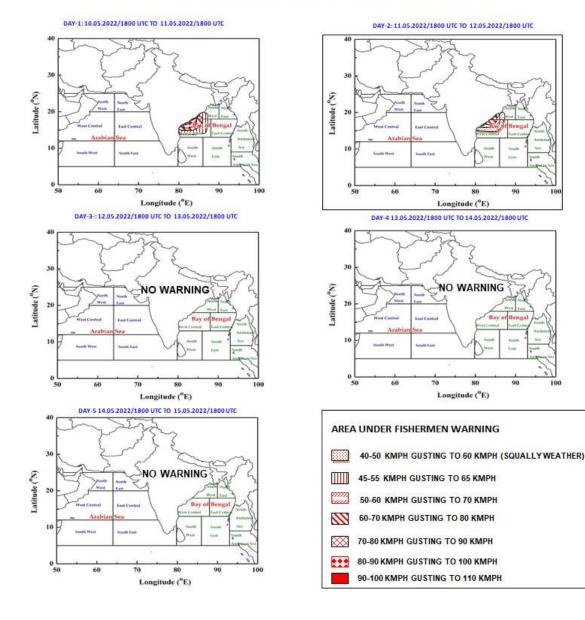


FISHERMAN WARNING GRAPHICS

90

100

INDIA METEOROLOGICAL DEPARTMENT FISHERMAN WARNING FOR BAY OF BENGAL AND ARABIAN SEA



STORM SURGE HEIGHT INFORMATION:

MANDAL/TALUK	DISTRICT	STATE / UNION TERRITO RY	NEAREST PLACE OF HABITATION	STORM SURGE (m) *	EXPECTED INUNDATION EXTENT (km)
Kakinada	East Godavari	Andhra Pradesh	Polekurru	0.3-0.6	Upto 0.11
Yanam	Yanam	Puducherry	Yanam	0.3-0.5	Upto 0.16
Amalapuram	East Godavari	Andhra Pradesh	Nimmakayala Kothapalle	0.3-0.4	Upto 0.15
Pithapuram	East Godavari	Andhra Pradesh	Ponnada	0.3-0.4	Upto 0.15
Tuni	East Godavari	Andhra Pradesh	Kona Forest	0.3-0.4	Nil

* The below listed surge heights are over and above astronomical tide.

